



AM 11: 22

Petition to Amend the Official Zoning Map

Before the City Council of the City of Raleigh, North Carolina

The petitioner seeks to show the following:

- That, for the purposes of promoting health, morals, or the general welfare, the zoning classification of the property described herein must be changed.
- 2. That the following circumstance(s) exist(s):
- Please check boxes where appropriate
- City Council has erred in establishing the current zoning classification of the property by disregarding one or a combination of the fundamental principles of zoning as set forth in the enabling legislation, North Carolina General Statutes Section 160A-381 and 160A-383.
- X Circumstances have so changed since the property was last zoned that its current zoning classification could not properly be applied to it now were it being zoned for the first time.
- The property has not heretofore been subject to the zoning regulations of the City of Raleigh.

- That the requested zoning change is or will be in accordance with the Raleigh Comprehensive Plan.
- 4. That the fundamental purposes of zoning as set forth in the N.C. enabling legislation would be best served by changing the zoning classification of the property. Among the fundamental purposes of zoning are:
 - to lessen congestion in the streets;
 - 2) to provide adequate light and air;
 - 3) to prevent the overcrowding of land;
 - to facilitate the adequate provision of transportation, water, sewerage, schools, parks, and other public requirements;
 - 5) to regulate in accordance with a comprehensive plan;
 - 6) to avoid spot zoning; and
 - 7) to regulate with reasonable consideration to the character of the district, the suitability of the land for particular uses, the conservation of the value of buildings within the district and the encouragement of the most appropriate use of the land throughout the City.

Date:

THEREFORE, petitioner requests that the Official Zoning map be amended to change the zoning classification of the property as proposed in this submittal, and for such other action as may be deemed appropriate.

Signature(s)

Tarhokie, LLC

By: 91908

Name: Vason L. Barron

Title: Attorney for Petitioner

Chice one chily	
Petition No.	
Date Filed:	
Filing Fee:	_
	Petition No. Date Filed:

2-9-09
9.19.08
Pd L, ck# 370/
1624 15 + COSL 4, 4

EXHIBIT B. Request for Zoning Change

Please use this form only – form may be photocopied. Please type or print

See instructions, page 6	Name(s)	Address	Telephone / E-Mail
1) Petitioner(s):	Tarhokie LLC	1840 Bowling Green Trail	(919) 870-8298
Note: Conditional Use District Petitioner(s) must be owner(s) of petitioned property.	c/o Eric S. Campbell	Raleigh, NC 27613	campbell ortho @bellsouth.net
2) Property Owner(s):	Tarhokie LLC	1840 Bowling Green Trail	(919) 870-8298
	c/o Eric S. Campbell	Raleigh, NC 27613	campbell ortho @bellsouth.net
3) Contact Person(s):	Jason Barron KLGates LLP	4350 Lassiter at North Hills Ave. Ste 300 Raleigh, NC 27619	(919) 743-7343 jason.barron@ klgates .com
	Terry Boylan - ESP Assoc.	14001 Weston Pkwy Ste. 100 Cary NC 27513	(919) 678-1070 / tboylan @espassociates.com
4) Property Description: Please provide surveys if proposed zoning boundary lines do not follow property lines.	Wake County Property Ident	tification Number(s) (PIN):	
	General Street Location (nea	arest street intersections):	Leesville Road
5) Area of Subject Property (acres):	2.06 Acres		
6) Current Zoning District(s) Classification: Include Overlay District(s), if Applicable	CUD O&I-1 (no overlay districts)		
7) Proposed Zoning District Classification: Include Overlay District(s) if Applicable. If existing Overlay District is to remain, please state.	CUD O&I-1 (no overlay dis	tricts)	

8) Adjacent Property Owners

The following are all of the person, firms, property owners, associations, corporations, entities or governments owning property adjacent to and within one hundred (100) feet (excluding right-of-way) of (front, rear, all sides and across any street) the property sought to be rezoned.

Office Use Only Petition No.	2-9-09

(Important: Include PIN Numbers with names, addresses and zip codes.) Indicate if property is owned by a condominium property owners association. Please complete ownership information in the boxes below in the format illustrated in the first box. Please use this form only – form may be photocopied – please type or print.

Name(s):

Street Address(es):

City/State/Zip:

Wake Co. PIN #'s:

See attached Exhibit B-1 for adjacent property owner information.

EXHIBIT B-1 ADJACENT PROPERTY OWNERS

0788-14-3140

Draymoor Manor Townhome Association, Inc. 3739 National Drive, Suite 101 Raleigh, NC 27612-4844 9412 Leesville Road

0788-04-7444

Stewart D. Marlowe John D. Titchener, Jr. P.O. Box 20667 Raleigh, NC 27619-0667 9501 Leesville Road

0788-04-7010

Martin W. Lloyd 9404 Treymore Drive Raleigh, NC 27617-5269 9404 Treymore Drive

0788-03-5875

Jay & Amanda Price 9405 Treymore Drive Raleigh, NC 27617-5269 9405 Treymore Drive

0788-03-4682

Alan Anothy Baltrus Lori Ann Baltrus 9404 Tweeds Mill Road Raleigh, NC 27617-5267 9404 Tweeds Mill Road

0788-03-4657

Ronald L. & Rachel B. Shope 9408 Tweeds Mill Road Raleigh, NC 27617-5267 9408 Tweeds Mill Road

0788-13-1669

City of Raleigh P.O. Box 590 Raleigh, NC 27602-0590 9316 Leesville Road

0788-13-0961

Terrell B. Robinson 13200 Ashford Park Dr. Raleigh, NC 27613-4143 13200 Ashford Park Drive

0788-13-0899

Angela C. Bradley 13202 Ashford Park Drive Raleigh, NC 27613-4143 13202 Ashford Park Drive

0788-13-1817

Jerry L. & Dianne T. Aiken Jessica R. Aiken 13204 Ashford Park Drive Raleigh, NC 27613-4143

0788-13-1844

Andrea S. Dangelo 13206 Ashford Park Drive Raleigh, NC 27613-4143 13206 Ashford Park Drive

0788-02-8717

Alton B. Smith, Jr. Mishew E. Smith c/o Drucker & Falk 11824 Fishing Point Drive Newport News, VA 23606-2679

0788-13-3564

Roy W. & Michelle L. Immelman 9325 Foxburrow Court Raleigh, NC 27613-7505 9325 Foxburrow Court

0788-03-5538

Jeanne K. Devita 9400 Tweeds Mill Road Raleigh, NC 27617-5267

0788-03-7900

Joseph & Traci Sullivan 9400 Treymore Drive Raleigh, NC 27617-5269

0788-04-9101

Draymore Manor Townhomes Association, Inc. 3739 National Drive, Suite 101 Raleigh, NC 27612-4844

07-88-13-3733

City of Raleigh P.O. Box 590 Raleigh, NC 27602-0590

0788-14-0013

Melinda Allen 13142 Ashford Park Drive Raleigh, NC 27613-4141

0788-03-3044

Alton B. Smith, Jr. Mishew E. Smith c/o Drucker & Falk 11824 Fishing Point Drive Newport News, VA 23606-23606-2679

0788-03-6844

Frank W. & Cynthia M. Just 9401 Treymore Drive Raleigh, NC 27617-5269

0788-03-9354

KC Propco LLC Kindercare Learning Center #1291 P.O. Box 6760 Portland, OR 97228-6760

0788-13-3411

Henry H. & Ann H. Rogers 9321 Foxburrow Court Raleigh, NC 27613-7505

0788-14-0007

Basil I. Uzochukwu 13140 Ashford Park Drive Raleigh, NC 27613-4141

0788-04-9190

James V. & Carey Lu Wisser 13138 Ashford Park Drive Raleigh, NC 27613-4141

Office Use Only Petition No.	2-9-09	
Date Filed:		

EXHIBIT D. Petitioner's Argument on Behalf of The Zoning Change Requested

Please use this form only - form may be photocopied - please type or print.

This section is reserved for the applicant to state factual information in support of the rezoning request.

Required items of discussion:

The Planning Department is instructed not to accept any application for amending the official zoning map without a statement prepared by the applicant analyzing the reasonableness of the rezoning request. This statement shall address the consistency of the proposed rezoning with the Comprehensive Plan and any other applicable Cityadopted plan(s), the compatibility of the proposed rezoning with the property and surrounding area, and the benefits and detriments of the proposed rezoning for the landowner, the immediate neighbors and the surrounding community.

Recommended items of discussion (where applicable):

- 1. An error by the City Council in establishing the current zoning classification of the property.
- 2. How circumstances (land use and future development plans) have so changed since the property was last zoned that its current zoning classification could not properly be applied to it now were it being zoned for the first time.
- 3. The public need for additional land to be zoned to the classification requested.
- 4. The impact on public services, facilities, infrastructure, fire and safety, parks and recreation, topography, access to light and air, etc.

PETITIONER'S STATEMENT:

- I. Consistency of the proposed map amendment with the Comprehensive Plan (www.raleighnc.gov).
 - A. Please state which District Plan area the subject property is located within and the recommended land use for this property:

The property is located in the Northwest Planning District. The property is located within a regional focus area on the office side of a policy boundary line.

B. Please state whether the subject property is located within any adopted Regional Center Plan, Small Area Plan, Corridor Plan, Neighborhood Plan, Watershed Plan, Streetscape Plan, Redevelopment Plan or other City Council-adopted plans and policies and discuss the policies applicable to future development within the plan(s) area.

The subject property is not located in any of the above named Plan areas. As indicated above, the property is located within a regional focus area.

C. Is the proposed map amendment consistent or inconsistent with the Comprehensive Plan and other City Council-adopted plans and policies?

The petitioner submits that this request is consistent with the Comprehensive Plan and other City Council-adopted plans and policies.

II. Compatibility of the proposed map amendment with the property and the surrounding area.

A. Description of land uses within the surrounding area (residential housing types, parks, institutional uses, commercial uses, large parking lots, thoroughfares and collector streets, transit facilities):

North - single family residential neighborhood

East - City of Raleigh elevated water storage tank and single family residential

South - daycare center

West – 104 unit apartment complex

B. Description of existing Zoning patterns (zoning districts including overlay districts) and existing built environment (densities, building heights, setbacks, tree cover, buffer yards):

All existing surrounding properties are developed - with two story apartments (CUD R-10) to the west, two story single family homes (R-6) to the north, a fifty-foot (+/-) high water tower to the east with single family (R-4) beyond, and a single story private daycare center (O&I-3) to the south of the subject tract. The entire western side of Leesville Road between Fairbanks Road and Westgate Road is zoned office and institution except for the Leesville Animal Hospital parcel, which is zoned Neighborhood Business. No overlay districts appear on City GIS mapping. Tree cover is average for an existing residentially developed area. Setbacks and buffers are assumed to be to City standards on surrounding properties.

C. Explanation of how the proposed zoning map amendment is compatible with the suitability of the property for particular uses and the character of the surrounding area

The zoning of the subject property will remain the same with requested revision to some of the existing conditions from previous zoning case Z-80-94.

III. Benefits and detriments of the proposed map amendment.

A. For the landowner(s):

Benefits for the landowner in revising the conditions of the previous zoning case (Z-80-94) are more flexibility in developing his site while still meeting code requirements for buffers, streetyards and building materials.

B. For the immediate neighbors:

Benefits for the immediate neighbors include the development of a low impact office building with compatible height and building materials that will complement existing office uses in the immediate area.

C. For the surrounding community:

Benefits for the surrounding community include the development of an office building that will provide additional professional services and employment opportunities in the immediate area.

IV. Does the rezoning of this property provide a significant benefit which is not available to the surrounding properties? Explain:

The proposed rezoning does not provide a significant benefit which is not available to the surrounding properties. The zoning will remain CUD O&I-1 but some of the Conditions that were part of zoning case Z-80-94 will be amended by this rezoning case to reflect the site's relationship to existing surrounding development that was not present at the time of the previous rezoning in 1994. The new conditions will allow development of this site to meet Code requirements just as the surrounding properties were required to do when they were developed.

Explain why the characteristics of the subject property support the proposed map amendment as reasonable and in the public interest.

The zoning and use will remain the same as shown in the Comprehensive Plan. This rezoning will include Conditions that will allow the site to be developed to current Code requirements and in harmony with the surrounding development. The petitioner submits that the rezoning is reasonable and in the public interest based on its compliance with the Comprehensive Plan as well as its suitability for the existing built environment.

V. Recommended items of discussion (where applicable).

a. An error by the City Council in establishing the current zoning classification of the property.

N/A

b. How circumstances (land use and future development plans) have so changed since the property was last zoned that its current zoning classification could not properly be applied to it now were it being zoned for the first time.

A condition of the previous rezoning (Z-80-94) required a 50' wide protective yard along the western boundary with PIN 0788 03 6479. The adjacent tract was at that time vacant and undeveloped. It is now a 104 unit apartment complex (medium residential density). A 20' wide Type C protective yard per Code is now requested.

A condition of the previous rezoning (Z-80-94) required a 20' wide streetyard along both street frontages. The applicant requests a reduction in width of the 20' wide streetyard along Westgate Road and along Leesville Road to an average 15' wide streetyard normally required by Code. The reduction is requested because the applicant is being required by the City of Raleigh and NCDOT to dedicate 25' width of extra right of way along Leesville Road (note: Condition 2 of Z-80-94 required only a 15' wide dedication of right of way along the Leesville Road frontage) and 15' width of extra right of way along Westgate Road for future road improvements at this intersection.

A condition of the previous rezoning (Z-80-94) required that "the primary building material shall be brick, 80% minimum for all building faces, not counting doors, roof or fenestration". The applicant requests a revision to this previous condition to allow for the

use of materials such as stone, masonry or similar high quality building materials that are more commonly used in building design at present.

c. The public need for additional land to be zoned to the classification requested.

The petitioner submits that, as recognized in the Comprehensive Plan, there is a need for employment generating uses in this area.

d. The impact on public services, facilities, infrastructure, fire and safety, parks and recreation, topography, access to light and air, etc.

N/A

VI. Other arguments on behalf of the map amendment requested.

The applicant desires to develop his property to existing Code requirements while using building materials that are compatible with the surrounding development and commonly used in the building industry at present.



Case File: Z-9-09 Conditional Use; Leesville Road and Westgate

Road

General Location: This site is located on the west side of Leesville Road, southeast of its

intersection with Westgate Road.

Planning District

/ CAC: Northwest / Northwest Umstead

Request: Petition for Rezoning from Office and Institution-1 Conditional Use to Office

and Institution-1 Conditional Use.

Comprehensive Plan

Consistency: This request is consistent with the Comprehensive Plan.

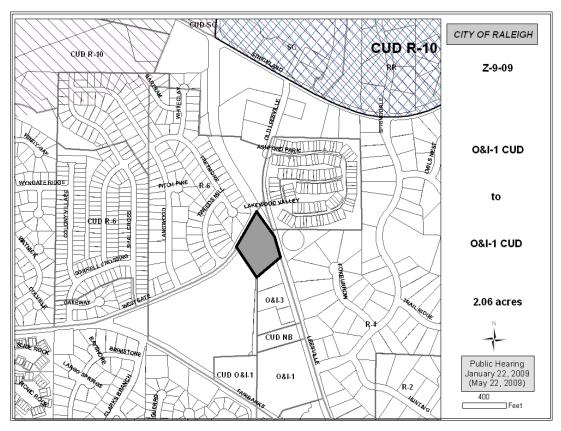
Valid Protest

Petition (VSPP): NO

Recommendation: The Planning Commission finds that this request is consistent with the

Comprehensive Plan and that this request be approved in accordance with

conditions dated January 28, 2009.



Z-9-09 Conditional Use **CASE FILE:** LOCATION: This site is located on the west side of Leesville Road, southeast of its intersection with Westgate Road. REQUEST: This request is to rezone approximately 2.06 acres, currently zoned Office and Institution-1 Conditional Use. The proposal is to rezone the property to Office and Institution-1 Conditional Use. **COMPREHENSIVE** PLAN CONSISTENCY: This request is consistent with the Comprehensive Plan. **RECOMMENDATION:** The Planning Commission finds that this request is consistent with the Comprehensive Plan and that this request be approved in accordance with conditions dated January 28, 2009. **FINDINGS** AND REASONS: (1) The request is consistent with the Comprehensive Plan. The site is within the Westgate Small Area Plan and the Pinecrest Pointe Small Area Plan, both of which designate this site as being appropriate for office uses. Both Small Area Plans also place the property on the nonresidential side of a policy boundary line. (2) The request is consistent and compatible with surrounding land uses. Applicant has offered zoning conditions prohibiting drive-thru services as well as residential uses. Conditions also limit building height, building materials and offer cross access to the property to the south fronting on Leesville Road. (3) The request being consistent, compatible and having no adverse impacts. could be considered reasonable and in the public interest. To PC: 1/27/09 Case History: City Council Status: To CC: 2/3/09 Staff Coordinator: Stan Wingo Motion: Butler Second: Anderson In Favor: Anderson, Bartholomew, Butler, Chambliss, Gaylord, Haq, Harris Edmisten, Mullins Opposed: Excused: This document is a true and accurate statement of the findings and recommendations of the Planning Commission. Approval of this document incorporates all of the findings of the Staff Report attached. (PC Chair) Signatures: (Planning Dir.) date: 1/29/09



Zoning Staff Report: Z-9-09 Conditional Use

LOCATION: This site is located on the west side of Leesville Road, southeast of its

intersection with Westgate Road.

AREA OF REQUEST: 2.06 acres

PROPERTY OWNER: Tarhokie LLC

CONTACT PERSON: Terry Boylan 678-1070

Jason Barron 743-7343

PLANNING COMMISSION RECOMMENDATION

DEADLINE: May 22nd, 2009

ZONING: <u>Current Zoning</u> <u>Proposed Zoning</u>

Office and Institution-1 Conditional

Use

Office and Institution-1 Conditional Use

<u>Current Overlay District</u> <u>Proposed Overlay District</u>

None None

ALLOWABLE

DWELLING UNITS: Current Zoning Proposed Zoning

Conditions prohibit residential. Conditions prohibit residential.

ALLOWABLE OFFICE

SQUARE FOOTAGE: <u>Current Zoning</u> <u>Proposed Zoning</u>

67,300 sq. ft. (0.75 FAR) 67,300 sq. ft. (0.75 FAR)

ALLOWABLE RETAIL

SQUARE FOOTAGE: <u>Current Zoning</u> <u>Proposed Zoning</u>

Retail uses not permitted (Per zoning

conditions)

Retail uses not permitted. (Per zoning

conditions)

ALLOWABLE

GROUND SIGNS: <u>Current Zoning</u> <u>Proposed Zoning</u>

Low Profile Low Profile

ZONING HISTORY: This property has been zoned Office and Institution-1 Conditional Use since it's

rezoning in 1994. (Case Z-80-94)

Conditions: dated 11/17/94

- 1. A fifty foot (50 ft.) wide protective yard shall be provided along the western boundary, adjacent to PIN number 0788.13-03-6479.
- 2. Fifteen feet along the Leesville Road frontage, SR 1822, shall be excluded from the rezoning and in lieu shall be dedicated for road right-of-way upon site plan approval or subdivision of the subject property, whichever shall occur first.
- 3. A twenty-foot deep street yard shall be employed along public street frontage.
- 4. Building height shall not exceed two stories or 35 ft., maximum, and shall contain a pitched roof. The primary building material shall be brick, 80% minimum for all building faces, not counting doors, roof or fenestration.
- 5. Development plans shall include a Stormwater Management Plan meeting the intent of CR 7107.
- 6. Only office building and institutional uses shall be permitted; no residential use or uses requiring special use approval shall be permitted.

SURROUNDING

ZONING: NORTH: R-6 CUD, R-10 CUD

SOUTH: R-10 CUD, O&I-3 EAST: R-4, R-10 CUD WEST: R-6 CUD, R-10 CUD

LAND USE: Vacant wooded land

SURROUNDING

LAND USE: NORTH: Single and Multifamily residential

SOUTH: Apartments, office uses

EAST: Water tower, single and multifamily residential

WEST: Single family residential, Apartments

DESIGNATED HISTORIC RESOURCES: This site is not located within a historic district and does not contain any historic landmarks.

EXHIBIT C AND D ANALYSIS:

COMPREHENSIVE PLAN SUMMARY

TABLE:

In addition to the various systems plans (i.e. Transportation Plan, Parks and Recreation Plan, etc.) that are part of the City's adopted Comprehensive Plan the following table summarizes the other comprehensive plan elements that have been adopted by the City Council.

Element	Application to case
Elellielli	Application to case

Planning District	Northwest
Urban Form	Residential Community Focus
Specific Area Plan	Westgate SAP and Pinecrest Pointe SAP
Guidelines	N/A

1. Consistency of the proposed rezoning with the Comprehensive Plan and any applicable Cityadopted plan(s).

This site is located in the Northwest Planning District within an area designated as a Residential Community Focus. The property is also located within the Westgate Small Area Plan and Pinecrest Pointe Small Area Plan. Both small area plans recommend office as the designated use for this site. Both plans also place the subject property on the nonresidential side of a policy boundary line. The request to rezone the property to Office and Institution-1 Conditional Use with amended conditions is consistent with the Comprehensive Plan.

2. Compatibility of the proposed rezoning with the property and surrounding area.

Applicant states that the zoning of the property will remain the same; the only change associated with this request is to current zoning conditions. Therefore the request is compatible with the surrounding area.

Staff agrees with this assessment, the proposal is consistent and compatible with surround zoning and land uses.

3. Public benefits of the proposed rezoning

Applicant states that the proposal benefits the community by allowing for the development of an office building that will provide additional professional services and employment opportunities in the immediate area.

The property is developable as currently conditioned; therefore the request provides very little additional public benefit.

4. Detriments of the proposed rezoning

There are no known detriments associated with this request.

5. The impact on public services, facilities, infrastructure, fire and safety, parks and recreation, etc.

TRANSPORTATION:

Leesville Road is classified as a major thoroughfare (2007 ADT 16,000) and exists as a 2-lane ribbon paved road with single turn lanes onto Westgate Road. City standards call for Leesville Road to be constructed as a 4-lane median divided roadway with a 65-foot back-to-back curb and gutter section with sidewalks on both sides within a 90-foot right-of-way. Westgate Road is classified as a secondary arterial (2007 ADT 13.000 vpd) and exists as 2-lane road with a soft-shoulder cross section within a 70-foot right-of-way. City standards call for Westgate Road to be constructed as a multi-lane facility with an 89-foot back-to-back curb and gutter section with sidewalks on both sides within a 110-foot right-of-way. The petitioner may wish to consider adding a condition stating that offers of cross-access will be provided to the property to the

south.

TRANSIT: This site is within close proximity of current or future bus routes but does not

provide an appropriate space for a bus stop. No transit easement is needed

upon subdivision approval.

HYDROLOGY: FLOODPLAIN: Yes

DRAINAGE BASIN: Haresnipe

STORMWATER MANAGEMENT: Pt. 10 Ch. 9 compliance, Neuse Buffer.

PUBLIC UTILITIES:

	Maximum Demand	Maximum Demand
	on Current Zoning	on Proposed Zoning
Water	Approx. <u>6,695</u> gpd	Approx. <u>6,695</u> gpd
Waste Water	Approx. <u>6,695</u> gpd	Approx. <u>6,695</u> gpd

The proposed rezoning would not impact the City's wastewater collection or water distribution systems. There are existing sanitary sewer and water mains located adjacent to the zoning case's boundary.

PARKS AND

RECREATION: This property is not adjacent to any greenway corridors. Park services are

planned to be provided by a proposed park located on Leesville Church Road.

WAKE COUNTY

PUBLIC SCHOOLS: There will be no increase in residential density on this site. Therefore the

proposal to rezone this property will not impact wake County Public Schools.

IMPACTS SUMMARY: There are no known impacts associated with this request.

OPTIONAL ITEMS OF DISCUSSION

1. An error by the City Council in establishing the current zoning classification of the property.

N/A

2. How circumstances (land use and future development plans) have so changed since the property was last zoned that its current zoning classification could not be property applied to it now were it being zoned for the first time.

Applicant states that the surrounding land uses in the area have changed since the previous rezoning in 1994 and the current zoning conditions are no longer necessary due to these changes. Previous conditions provided a 50' wide protective yard along the western boundary and required a 20' streetyard along both street frontages.

Staff agrees with the applicant's position. When rezoned in 1994, the adjacent tract to the west was at that time vacant and undeveloped. It has since been developed as a medium density residential apartment complex and will be buffered by the required 20' wide Type C protective yard. Applicant will be required to provide right of way dedication along both street frontages at time of site plan submittal.

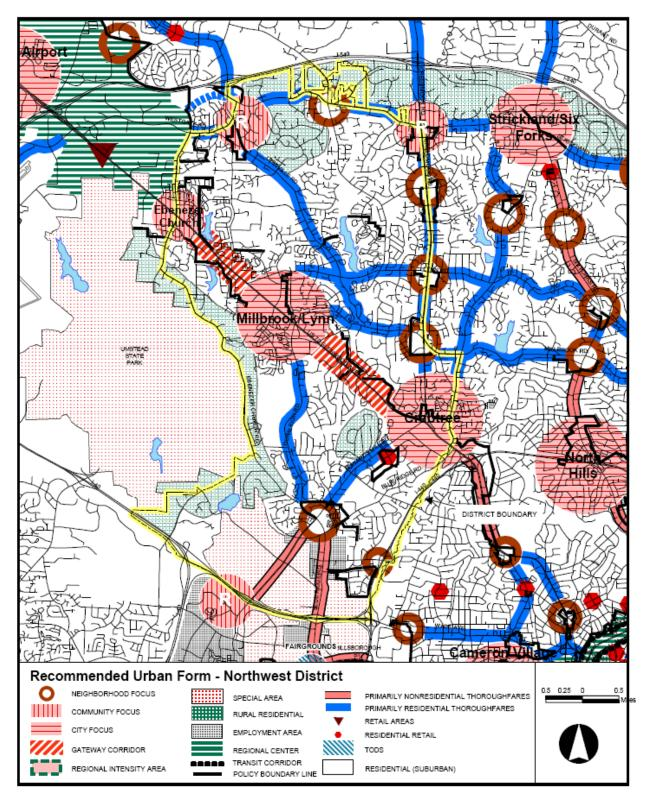
APPEARANCE

COMMISSION: This request is not subject to Appearance Commission review.

CITIZENS'

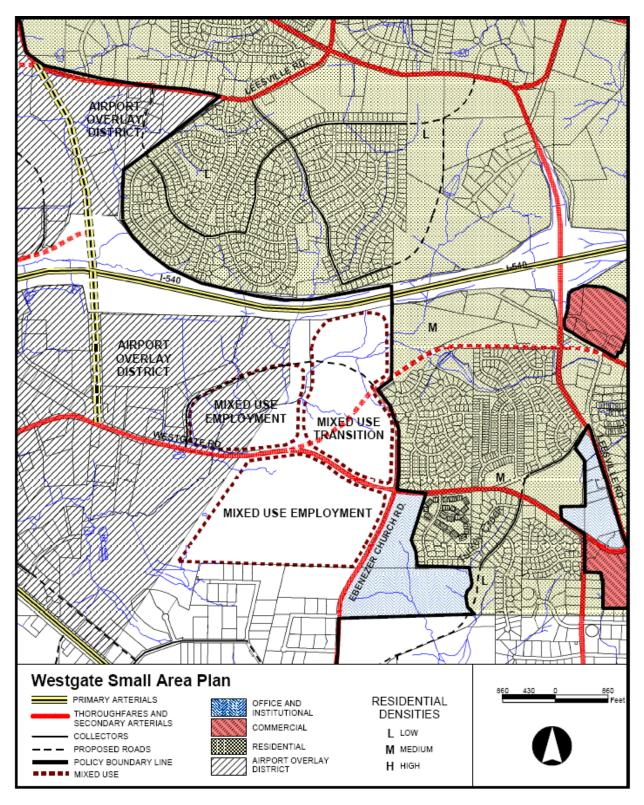
ADVISORY COUNCIL: DISTRICT: Northwest Umstead

CAC CONTACT PERSON: Jay Gudeman 789-9884



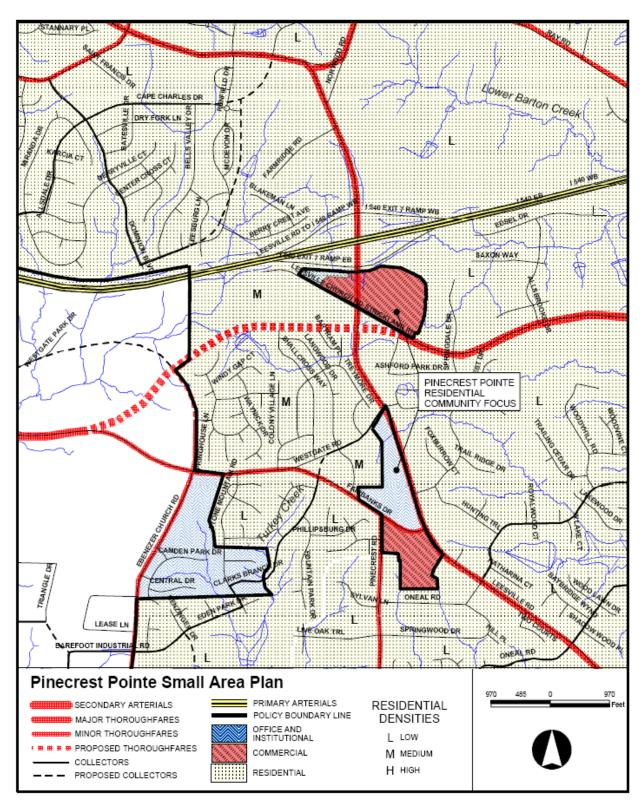
6/06 Raleigh Comprehensive Plan

Northwest District 5-5.F



Westgate Small Area Plan 11-20.2

Raleigh Comprehensive Plan 10/02



Pinecrest Pointe Small Area Plan 11-13.2

Raleigh Comprehensive Plan 12/06