

# East Cabarrus Green Street

Streetscape Capital Program
Presentation to the Central CAC
October 6, 2014 – Jason S. Myers



## Introduction

- Project Background
- Draft Design Concepts
- Challenges/Opportunities
- Next Steps
- Gathering Your Input

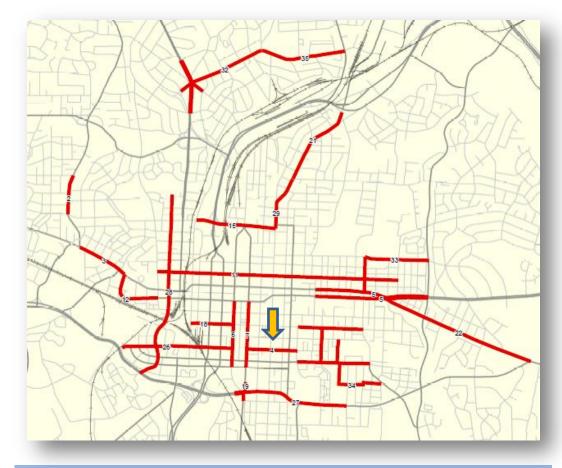
The purpose of this open house and presentation is to communicate the ideas generated so far and gather input on how to refine them.



## Streetscape Priority

#### Prioritized Streetscape Projects (Jan 2013)

- 1. Hillsborough Street: Phase II (Rosemary)
- 2. Oberlin Road
- 3. Hillsborough Street: Phase IV (Cameron)
- 4. East Cabarrus Street
- New Bern/Edenton Corridor (Swain to Raleigh Blvd)
- 6. Salisbury Street
- 7. Wilmington Street



2013 Transportation Bond: Allocated \$1.7 Million for streetscape projects



### **Green Streets**

#### From 2030 Comprehensive Plan:

#### Policy DT 2.9

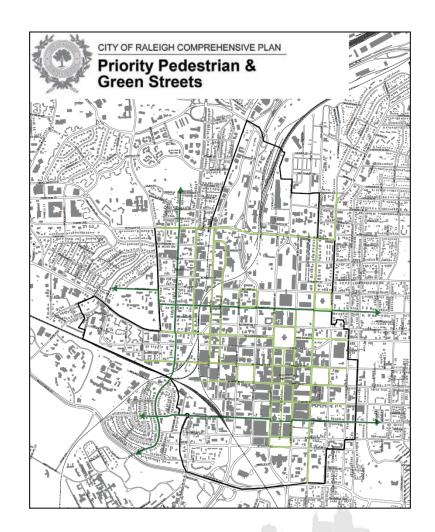
#### **Downtown Green Streets**

Preserve and expand the City's greenway system along Green Streets in downtown, using it to help connect housing, employment, commercial, and recreational areas.

#### Action DT 2.8

#### **Green Street Design Standards**

Study, schedule, design, and fund new facilities that integrate sustainable streetscape technologies for the Green Streets identified on Map DT-4. Use initial implementation of Green Streets to refine the concept and identify additional streets where implementation is appropriate.





# Draft Plan Design Elements – West



- Build improved streetscape at Prince Hall lodge
- Install curb extensions @ Blount and Person
  - May include stormwater treatment
- Install pervious pavers for parking lanes between Blount and Person.
- Upgrade streetlights where needed.
- Install shared marking lanes for bicyclists where appropriate.



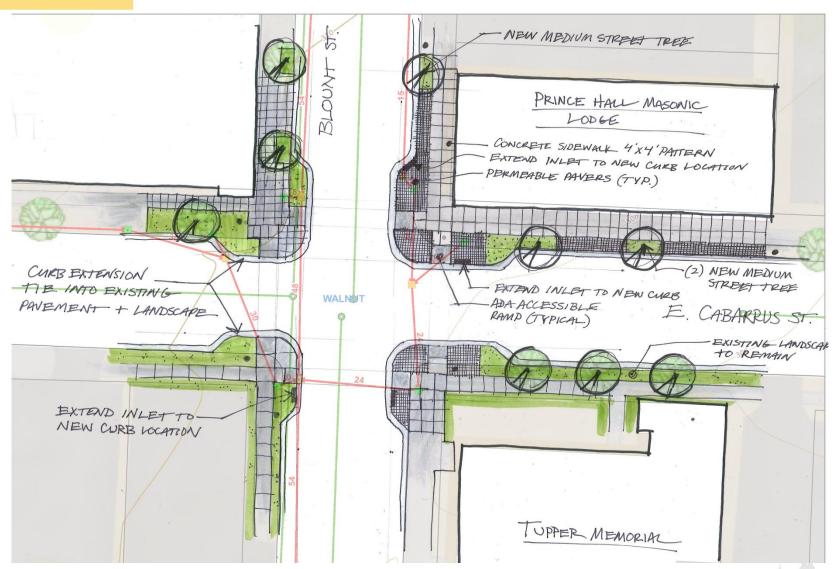
# Draft Plan Design Elements – East



- Remove traffic signal and replace with a 4-way stop at the Bloodworth intersection.
- Complete sidewalk on north side from East St. to Swain St.
- Upgrade streetlights where needed.
- Install shared marking lanes for bicyclists where appropriate

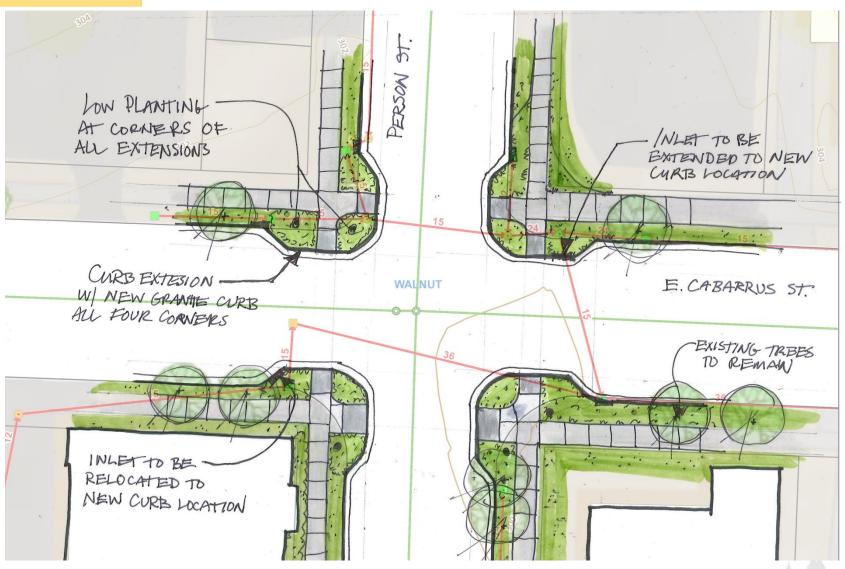


#### **Blount Street Intersection**





#### **Person Street Intersection**





### **Stormwater Treatment Concept**



May be incorporated into curb extensions.

Removes pollutants from rain water before they enter Little Rock Creek.



### **Pervious Pavers**

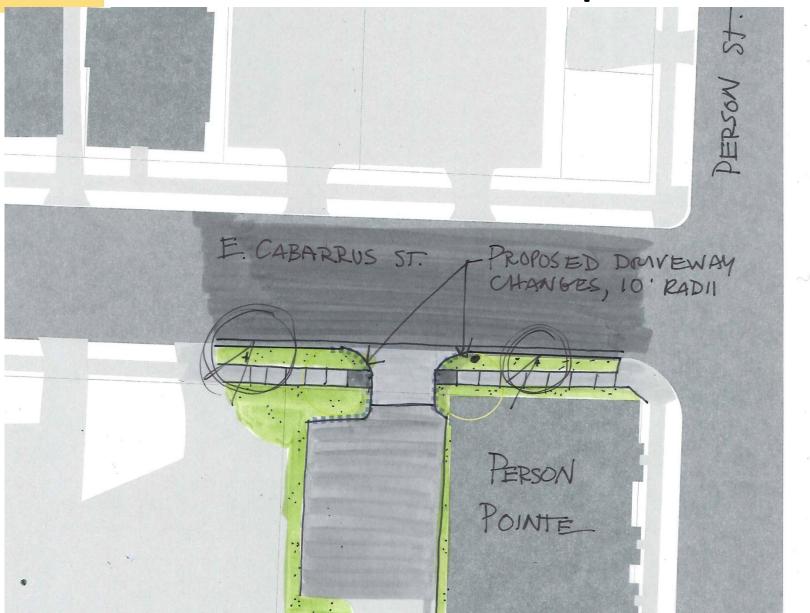


Example application in a parking lot.

Improve water quality and tree health in addition to aesthetic improvement.

OTP
office of transportation planning

**Person Pointe Improvements** 





## **Complete Missing Sidewalk**





# Challenges/Opportunities

- Prince Hall Historic Overlay District
  - Requires Certificate of Appropriateness
  - Raleigh Historic Developments Commission (RHDC) will review
- The city may be eligible for grant funds to test pilot stormwater technologies on historic city streets.



## Next Steps

• Incorporate Feedback • Refine Elements Refine Obtain Certificate of Appropriateness • (for elements in Prince Hall Historic Overlay District) **RHDC**  Review and Comment Period for Draft Final Plan **Draft Plan** • Review and Approval by City Council City Council Engineering Design Construction **Implement** 



# Your Input is Valuable

- Provide comments on sheets provided.
- View Slides and Posters on city website.
  - Search for "East Cabarrus Green Street."
  - Sign up for email communications
- Comment by email or phone
  - Jason.Myers@RaleighNC.gov
  - **-** 919-996-2166
- Attend Raleigh Historic Development Commission (RHDC) Meeting
- Draft final plan will be available for public review and comment before City Council consideration.



# Appendix: 2013 Prioritization Scoring

Criteria	East Cabarrus Score	Possible Points
Transit Support	3	6
Pedestrian Safety	5	5
Appearance Enhancement	2	4
Pedestrian Demand	4	4
Cycling Integration	4	4
Return on Investment	3	3
2030 Comprehensive Plan Action Item	3	3
Reinvestment Area	3	3
Traffic Volume	1	3
Total Score	28	35