

City of Raleigh Development Plans Review Center One Exchange Plaza Raleigh, NC 27602 (919) 996-2626 www.raleighnc.gov

Case File / Name: S-51-14 / DMI Storage Subdivision

General Location: The site is located on the south side of Newton Road, east of the intersection of

Newton Road, and Six Forks Road.

CAC: North

Nature of Case: Subdivision of one 7.78 acre parcel into two parcels, lot 2 being 2.92 acres, and

lot 3, 4.76 acres. Lot 1 exists and is not included in this proposal with the

exception of an associated access easement.

**Contact:** Chad Chastain, Ayer Design Group

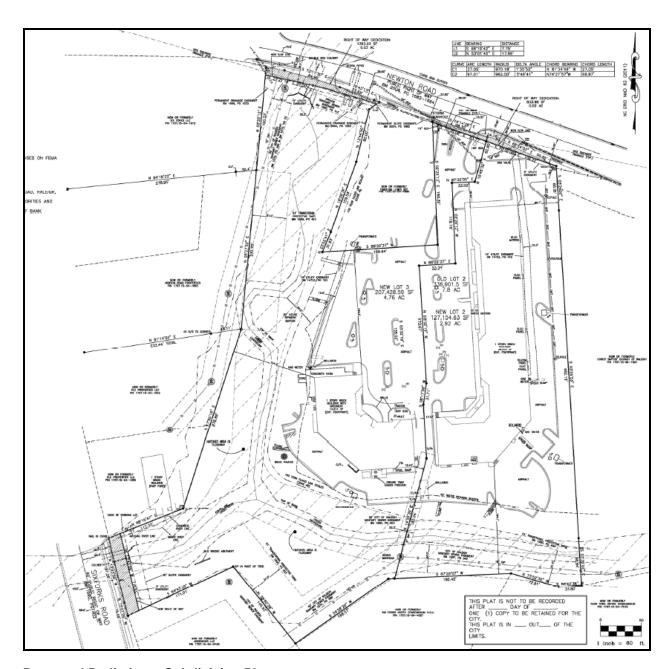
**Design Adjustment:** Two Design Adjustments have been approved by the Public Works Director:

1. A Design Adjustment waving the required block perimeter. Natural features and existing riparian buffers bisecting the property negate the possibility of a public street through the parcel.

2. A Design Adjustment for the allowance of an alternative streetscape consisting of existing street trees, a planting strip of varying width between back of curb and an existing sidewalk, along both Newton Road (Public works Project PW-2004-10), and Six Forks Road. A fee in lieu is to be charged for the additional 1' of width for the sidewalk along Six Forks Rd.

Administrative Alternate: NA



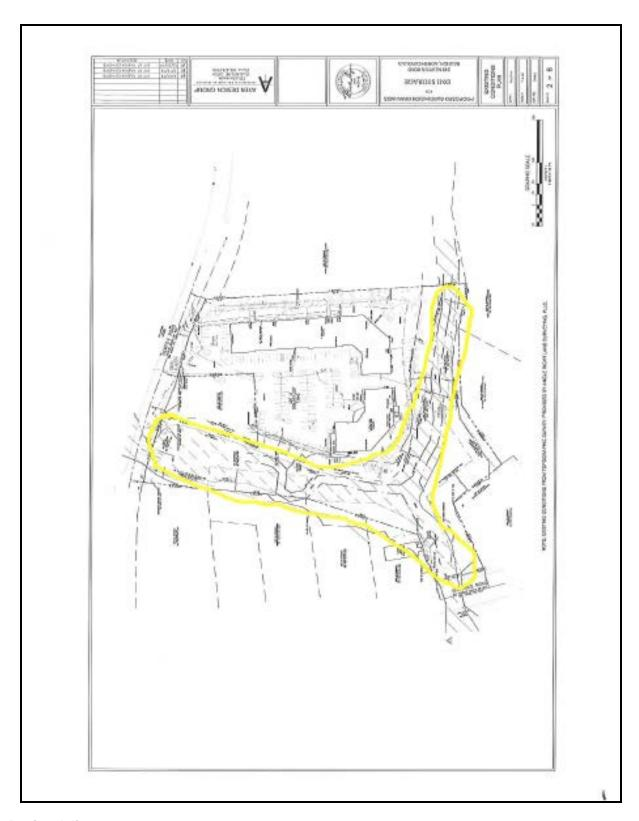


**Proposed Preliminary Subdivision Plan** 

3

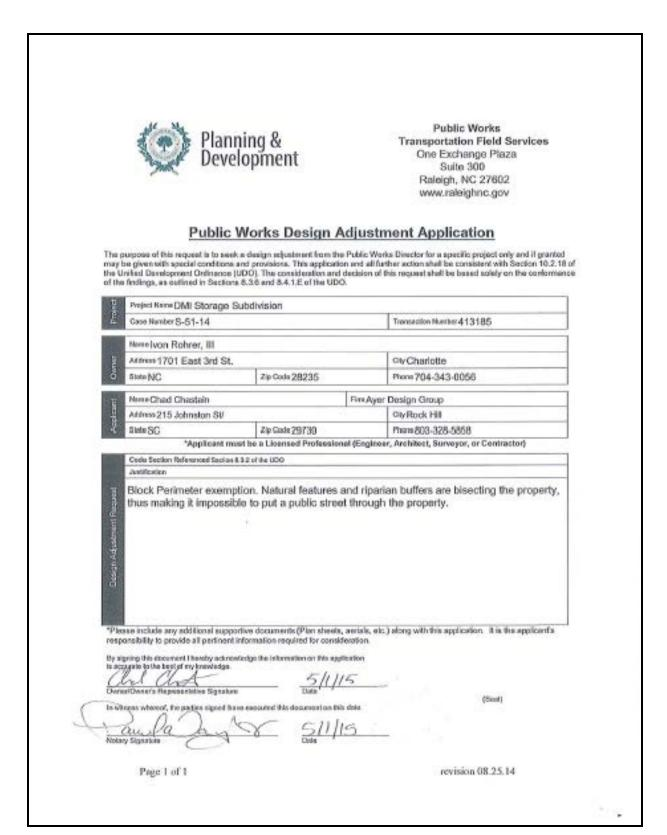
|  | *  |  |
|--|--|--|
| Public Works Design Adjustment   | – Staff Response   |  |
| Per Section 10.2.18.C of the Unified Development Ordinance, the Pe<br>heads of other City departments regarding the review of the reques<br>approve with conditions or deny the request, but must do so within<br>Additional time may be necessary if a municipal or state entity is in<br>study is submitted in conjunction with the request. | ublic Works Director may consult with the<br>t. The Public Works Director may approve,<br>60 days of the receipt of a completed application. |  |
| Project Name DMI Storage   | Date Completed Application Received 5/01/15  |  |
| Gran Number S-51-14  | Transction/furnher 413185  |  |
| Staff supports the request. Highlighted or unotepualistic and supports the request.  | the next sheet is the buffer area.   |  |
| Staff Member Rone haagen Su  | pport Request 📝 Does Not Support 🗌   |  |
| Approve Approval wit  Richard L. Kelly, Interim Public Works Director  "The Public Works Director may also authorize a designee to sign  | 5/7/15<br>Date   |  |
| Conditions for Approval  |  |  |
| Appeal of the decision from the Public Works Director's<br>Board of Adjustment (see Section 10.2.18.C3b).  | hall be made in writing within 30 days to the  |  |
| One Exchange Plaza, Suite 300<br>Raleigh, NC 27601   | Phone: 919-996-3030<br>www.roleighnc.gov   |  |
|  |  |  |

Design Adjustment 1



Design Adjustment 1

S-51 -2014



**Design Adjustment 1** 

| . Per                         | Section 10.2.18.<br>ds of other City | orks Design Adjustment  C of the Unified Development Ordinance, the P departments regarding the review of the reque                       | ublic Works Director may co<br>st. The Public Works Directo | nsult with the r may approve,   |
|-------------------------------|--------------------------------------|---|---|---------------------------------|
| Ado                           | litional time may                    | tions or deny the request, but must do so within<br>the necessary if a municipal or state entity is in<br>n conjunction with the request. |   |                                 |
| Pojet                         | Project Name  Case Number            | DMI Storage Subdivision   | Date Completed Application R                                | 4/15/2015                       |
|                               | Cope Nonice                          | S-51-2014   | 4′  | 3185                            |
| Staff Response/Recommendation | Newton F<br>Newton F                 | commends Approval.<br>Road was done as a Public Work<br>Road to its ultimate width and ins<br>s PW-2004-10.                               |   |                                 |
| Pul                           | Staff Member                         | Rene Haagen Su<br>birector's Action:  | pport Request 🔽   | Does Not Support                |
|                               | GA                                   | Approve Approval wit  | h Conditions  | Deny []                         |
|                               |                                      | Interim Public Works Director   |   | Date                            |
| Conditions for Approval       | ne Public Works                      | s Director may also authorize a designee to sign  | in nis stead. Please print nar                              | ne and title next to signature. |
| Anr                           |                                      | clsion from the Public Works Director s<br>nent (see Section 10.2.18.C3b).  | hall be made in writing                                     | within 30 days to the           |
|                               | i a oi Aajastii                      | (   |   |                                 |



#### Public Works Transportation Field Services

One Exchange Plaza Suite 300 Raleigh, NC 27602 www.raleighnc.gov

# Public Works Design Adjustment Application

The purpose of this request is to seek a design adjustment from the Public Works Director for a specific project only and if granted may be given with special conditions and provisions. This application and all further action shall be consistent with Section 10.2.18 of the Unified Development Ordinance (UDO). The consideration and decision of this request shall be based solely on the conformance of the findings, as outlined in Sections 8.3.6 and 8.4.1.E of the UDO.

| ğ      | Project Name DMI Storage Sub                | division       |                |                           |
|--------|---|----------------|----------------|---------------------------|
| 8      | Case Number S-51-14                         |                |                | Transaction Number 413185 |
|        | Name Ivon Rohrer, III                       |                |                |                           |
| ē      | Address 1701 East 3rd St.                   |                | City Charlotte |                           |
| ð      | State NC                                    | Zip Code 28235 |                | Phone 704-343-0056        |
|        | Name Chad Chastain Address 215 Johnston St/ |                | Firm Ayer      | Design Group              |
| bolica |   |                | ,              | City Rock Hill            |
| ₹      | State SC                                    | Zip Code 29730 |                | Phone 803-328-5858        |

"Applicant must be a Licensed Professional (Engineer, Architect, Surveyor, or Contractor)

Code Section Referenced Section 8.5.1.G

Justification

Existing trees planted and growing along existing frontage of Newton Rd. and along Six Forks Rd. frontage will satisfy streetscape requirements. Existing planting strip along Newton Rd. (between back of curb and sidewalk) varies from approx. 2'-2.5' in width. Existing trees to satisfy streetscape requirements are located behind existing sidewalk.

"Please include any additional supportive documents (Plan sheets, aerials, etc.) along with this application. It is the applicant's responsibility to provide all pertinent information required for consideration.

By signing this document I hereby acknowledge the information on this application is accurate to the best of any knowledge.

flut and

Date

Owner/Owner's Representative Signature

Date

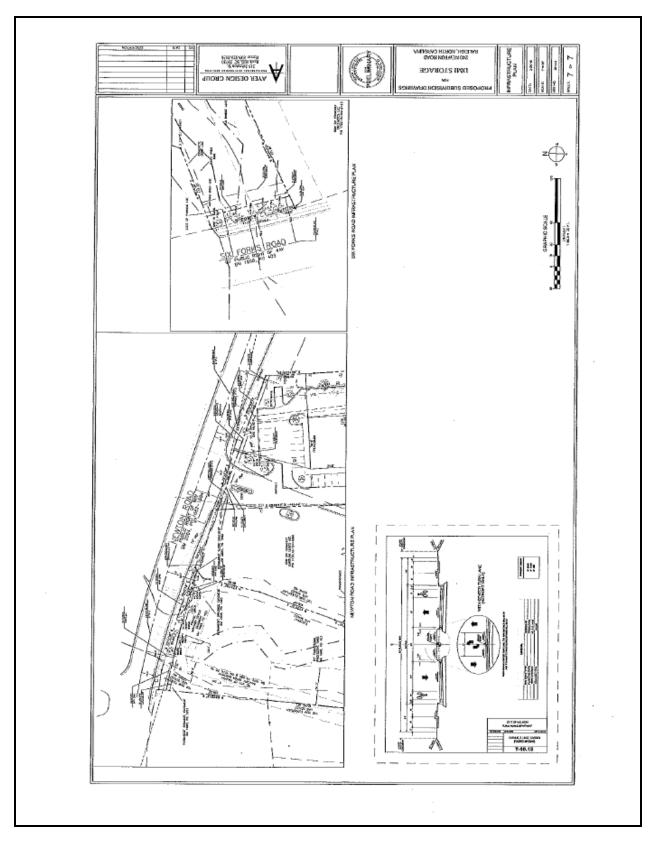
Notery Signature

5/15

Page 1 of 1

revision 08.25.14

## **Design Adjustment 2**



Design Adjustment 2

SUBJECT: S-51-14 / DMI Storage Subdivision

CROSS-

REFERENCE: Transaction # 413185, SC-9-89

**LOCATION:** The site is located inside the city limits.

**PIN:** 1707544643

**REQUEST:** This request is to approve the subdivision of a 7.78 acre tract into 2 lots, zoned

SC (Shopping Center), and CM (Conservation Management).

OFFICIAL ACTION: Approval with conditions

# CONDITIONS OF APPROVAL:

## Prior to Planning Department authorization to record lots:

- (1) That the applicant provide an offsite parking lease agreement or easement for customer parking within 400' of any entrance to the principal use, or within1,000 feet for employee parking to fulfill the required parking, and the applicant shall provide the required off-street parking as long as the principal use shall continue and shall agree that the principal use shall be discontinued should the required off-street parking no longer be provided on these off-site parcels or their equivalent as required by section 10-2081(c)(3);
- (2) That a cross access agreement among all affected lots is recorded with the Wake County Register of Deeds within 1 working day of the plat recordation. Recorded copies of the documents shall be provided prior within 14 days of recordation;
- (3) That as demolition permits are required prior to map recordation the permit number(s) are to be shown on the map;
- (4) That the 20' slope easement along the property frontage along Six Forks Road is shown on the plat for recordation with the Wake County Register of Deeds;
- (5) That ½ of the 126' required right of way for Six Forks Road, and ½ of the required 76' right of way for Newton Road is dedicated to the City of Raleigh and a copy of the recorded plat be provided to the City prior to building permit issuance;
- (6) That the 5' General Utility Placement Easement outside of, and adjacent to, the proposed Right of Way for both Six forks Road and Newton Road is shown on the plat for recordation in the Wake County Register of Deeds Office;

- (7) That a fee in lieu will be paid to the City of Raleigh for 1' of additional sidewalk width for the full length of the property frontage along both Six Forks Road, and Newton Road;
- (8) That flood prone areas, as approved by the City Stormwater Engineer are shown on the preliminary plan and shall be shown on the recorded map;
- (9) That riparian buffers, in accordance with the preliminary plan and the State of North Carolina regulations, shall be shown on plats for recording along with a note stating "The areas shown on the recorded plat identified as Neuse River Riparian Buffer shall be maintained in their natural or mitigated condition, No person or entity shall fill, grad, excavate, or perform any other land-disturbing activities; nor cut, remove, or harm any vegetation; nor construct any structures nor add any additional impervious surface, nor allow animal grazing or water or any other agricultural use on such protected areas without written authorization from NC Division of Water Quality in accordance with the Riparian Buffer Protection Rules (15A NCAC 2B.0233 or .0259)."
- (10) That the tree conservation areas shown on the required permit be recorded with metes and bound showing the designated Tree Conservation Areas and shall be in compliance with Chapter 9 of the Unified Development Ordinance;
- (11)That 50-foot wide greenway corridor extending from Stream Top of Bank on west side of parcel, or a corridor the width of the floodplain, whichever is less, is to be reserved for greenway easement for the entire length of the stream within the property boundary (Sec.10-3021) and that this reservation is shown on the plat for recordation;
- (12) That the appropriate verification of building compliance is provided to the Development Services Department prior to approval of the preliminary plat;

| I hereby certify this adn | ninistrative decision.  |
|---------------------------|---|
| Signed:(Planning Dir.)    | Kimth Bown (S. Barler) Date: 6-22-15  |
| Staff Coordinator:        | Michael Walters   |
|                           | SEE LAST PAGE FOR IMPORTANT INFORMATION ON THE NEXT STEP IN THE SUBDIVISION PROCESS.  |
| FINDINGS:                 | City Administration finds that this request, with the above conditions being met, conforms to Part 10 Sections 10-2041, and 10-2030, and Part 10A, the Unified Development Ordinance including Chapters 8 and 10. This approval is based on a preliminary plan dated 04/21/15 owned by Development Management, Inc., submitted by Chad Chastain, Aver Design Group. |

**ZONING:** 

AA: 3271

Case File: S-51-14

**ZONING** 

**DISTRICTS:** SC (Shopping Center), and CM (Conservation Management).

**TREE** 

**CONSERVATION:** This project is required 1.36 acres for tree conservation. This project has

proposed 1.50 acres which is broken into:

Primary: 1.50 acres Secondary: 0 acres

**PHASING:** There is one phase in this development.

#### **COMPREHENSIVE**

**PLAN:** 

**GREENWAY:** There is greenway on the site, 50' reservation in accordance with the city code.

STREET

**PLAN MAP:** Dedication of right-of-way of the following street is required by the Street Plan Map of

the Comprehensive Plan. Newton Road was a City Project in 2006 and widened

Newton Road to the ultimate section.

| Street Name    | Designation      | Exist. R/W | Prop. R/W | Slope<br>Ease. | Util.<br>Ease. |
|----------------|------------------|------------|-----------|----------------|----------------|
| Six Forks Road | Ave. 6 Ln., Div. | 90'        | ½ - 126'  | 20             | 5              |
| Newton Road    | Ave. 2-Ln., Div  | Variable   | 1⁄2 - 76' | None           | 5'             |

Additional right-of-way to be dedicated is reimbursable under the facility fees program.

**CONSTRUCTION:** 

Proposed street improvements shall conform to normal City construction standards. Newton Road and Six Forks Road have been improved and will not require construction at this time.

| Street Name    | Designation      | Ex.<br>sidewalk | Prop.<br>sidewalk | Ex. street<br>(boc -boc) | Prop. street<br>(boc to boc) |
|----------------|------------------|-----------------|-------------------|--------------------------|------------------------------|
| Six Forks Road | Ave. 6 Ln., Div. | 5'              | None              | 65'                      | None                         |
| Newton Road    | Ave. 2-Ln., Div  | 5'              | None              | 41'                      | None                         |

**CIRCULATION:** 

The Block perimeter has been met. There are Riparian Buffers contained within the subdivision that would not allow for any public street. A Design Adjustment has been approved.

TRANSIT: NA

**COMPREHENSIVE** 

PLAN: NA

SUBDIVISION STANDARDS:

**LOT LAYOUT:** The minimum lot size in SC zoning district is 5000 sq. feet. The minimum lot

depth in this zoning district is 70 feet. The minimum lot width of an interior lot in this zoning district is 45 feet. The minimum area and minimum width for a lot in CM zoning district is not applicable. Lots in this development conform to these

minimum standards.

**PUBLIC UTILITIES:** City water and sewer services are available. The subdivider is responsible for

installation of all lines necessary to provide service to this site.

**SOLID WASTE**: Individual lot service by the City is to be provided.

BLOCKS / LOTS /

**ACCESS:** Lot arrangement and access conform to Chapter 8 of the UDO. Block Perimeter

requirement has been waved as per a Design Adjustment by the Public Works

Director.

**STREETSCAPE** 

**TYPE:** Newton Road has been improved. The street trees are placed behind the

sidewalk. A Design Adjustment has been approved. A fee in lieu will be applied for 1' of sidewalk on Six Forks Road prior to recordation. The applicable

streetscape for Six Forks Road is an Avenue 6 lane, divided street type, and for Newton Road, an Avenue 2 Lane divided street type. No construction is

proposed along either Six Forks road, and/or Newton Road.

**PEDESTRIAN:** Proposed sidewalk locations conform to City regulations. Sidewalks exist along

the project side of both Six Forks Road, and Newton Road. A fee in lieu will be

applied for 1' of sidewalk on Six Forks Road and Newton Road.

**FLOOD HAZARD:** There are no flood hazard areas on this site.

STORMWATER

**MANAGEMENT:** This site is subject to stormwater management controls in accordance with

Article 9 chapter 2 of the Unified Development Ordinance. Each lot will address stormwater compliance at time of further development or further subdivision.

WETLANDS / RIPARIAN

**BUFFERS:** Neuse River riparian buffers are present on this site.

**STREET NAMES:** No new streets are being proposed with this development.

**OTHER** 

**REGULATIONS:** Developer shall meet all City requirements, including underground utility service,

flood protection measures, and the soil erosion ordinance, unless specifically

varied by this approval.

#### SUNSET DATES:

If significant construction has not taken place on a project after preliminary subdivision approval, that approval may "sunset" and be declared void, requiring re-approval before permits may be issued. To avoid allowing this preliminary approval to "sunset", the following must take place by the following dates:

3-Year Sunset Date: June 22, 2018

Record 100% of the land area approved.

## WHAT NEXT?:

- MEET ALL CONDITIONS OF APPROVAL.
- <u>COMPLETE CONSTRUCTION DRAWINGS FOR ANY PUBLIC</u>
  <u>IMPROVEMENTS</u> Streets, Utility lines to be owned and maintained by the City. and submit them to the Development Plans Review Center for approval.
- HAVE A REGISTERED SURVEYOR PREPARE FINAL PLATS FOR RECORDING. These also must be submitted to the Development Plans Review Center for authorization signature prior to recording with the Wake County Register of Deeds.
- MEET THE REQUIREMENTS OF THE SUNSET THRESHOLDS AS NOTED ABOVE.

# FACILITY FEES REIMBURSEMENT:

If oversized street construction takes place, or greenway or oversized public street right-of-way is conveyed to the public, the owner is responsible for application to the City for reimbursement allowed by Code. Reimbursement takes place twice a year in January and July; a written request must be filed with the Planning Department for greenway and street right-of-way; and in the Engineering Department for street construction; by the first working day in November and May each year.